

ORINDA FIRE EVACUATION

Guide & General Information

For life threatening emergencies, call:

911

- Orinda Police Non-Emergency Line (925) 254-6820
- Moraga-Orinda Fire District (925) 258-4599
- Contra Costa Animal Control (925)-608-8400
- Red Cross (415) 427-8000



www.cwsalerts.com

(Contra Costa County)



www.nixle.com

text your zipcode to #888777 for nixle messages.



www.cityoforinda.org (use the Notify Me button)



www.nextdoor.com

Know Your Zone! Go online to **Protect.Genasys.com** and search for your address.

• Zonehaven Aware is now Genasys Protect •

EVACUATING

Plan ahead! Identify primary and contingency routes to use during an evacuation. Find the direct routes from your home or neighborhood to a primary evacuation point.

Don't wait for the evacuation **order**. Get ready to leave at, or before, an offical **warning**.

When evacuations are ordered...

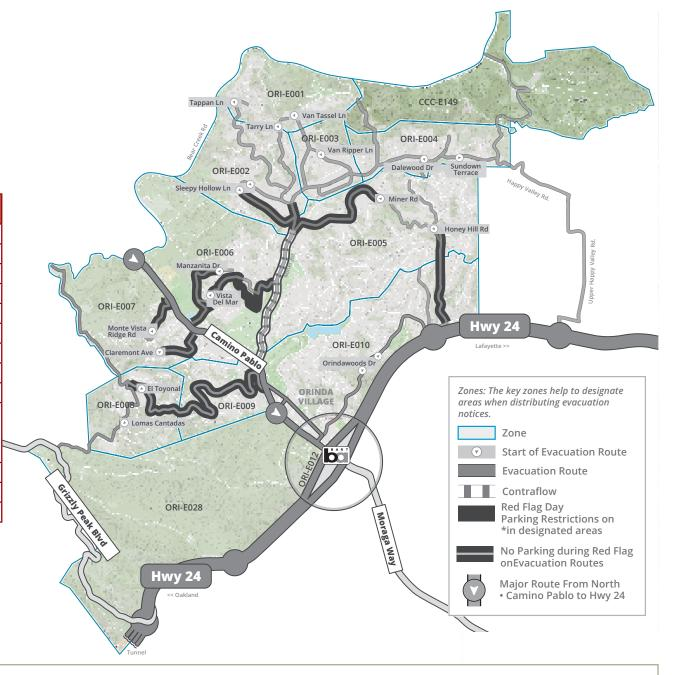
Take only **one** vehicle. **Leave room** on the road for emergency vehicles.

-Fire engines, ambulances, and police cruisers-

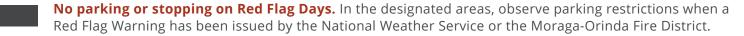
Follow **directions** given by police officers, City of Orinda staff or other emergency response officials during the evacuation process.

NORTH

Areas commonly known as:					
ORI-E001	Sand Hill/Sunnyside				
ORI-E002	Sleepy Hollow				
ORI-E003	Lombardy Lane/Van Ripper				
ORI-E004	Dalewood Drive/Sundown Terrace				
ORI-E005	Upper Miner Road/North Orinda				
ORI-E006	Manzanita Dr				
ORI-E007	Monte Vista				
ORI-E008	Upper El Toyonal				
ORI-E009	Lower El Toyonal				
ORI-E010	Orinda Village Commercial Area, Orindawoods and the area Southwest of Lake Cascade from Camino Sobrante to Charles Hill Rd				
ORI-E012	Orinda BART Station				
ORI-E028	De Laveaga Trail and Siesta Valley				
CCC-E149	Orinda View				

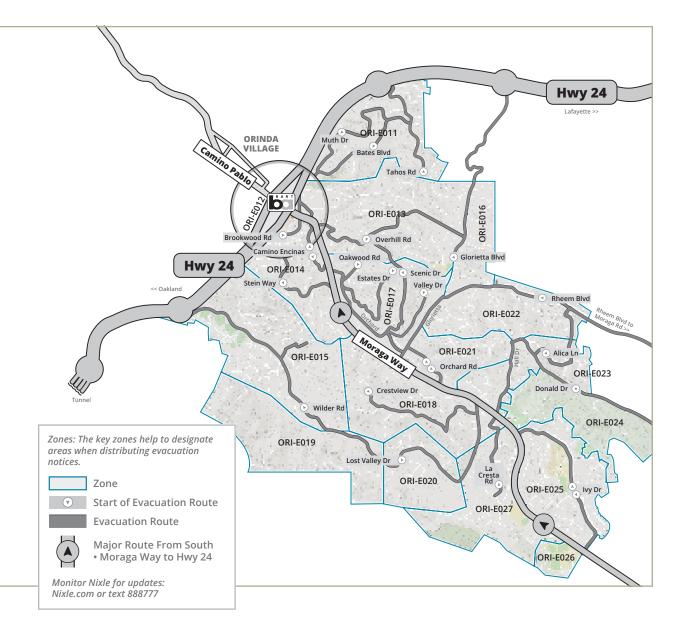






SOUTH

Areas commonly known as:					
ORI-E011	North East Orinda, South of HWY 24 including Tahos Rd, Bates Blvd, Muth Dr to the Orinda Cross Roads Area.				
ORI-E012	Orinda BART Station				
ORI-E013	Overhill Rd and Tara Rd				
ORI-E014	Brookwood Rd, and Stein Way area East of HWY 24				
ORI-E015	Wilder Development				
ORI-E016	Northern portion of Glorietta Blvd to Lafayette Reservoir Boundary				
ORI-E017	Orchard Rd, Estates Dr, Scenic Dr				
ORI-E018	Crestview Drive, Central Moraga Way				
ORI-E019	Eastern Sibley Volcanic Regional Park				
ORI-E020	Lost Valley				
ORI-E021	West Donald Drive and Orchard Rd				
ORI-E022	Western portion of Rheem Blvd to the Hall roundabout				
ORI-E023	Donald Dr to Mulholland Ridge and Hall Dr				
ORI-E024	Orinda Oaks Open Space and Mulholland Ridge				
ORI-E025	Ivy Drive				
ORI-E026	Miramonte High School				
ORI-E027	La Cresta Rd and Don Gabriel Way				





Updated 2024

GET LOCAL ALERTS

Register for CWS online at www.CWSalerts.com

Text your zipcode to #888777 to sign up for Nixle messages

BEING PREPARED

Get Ready to Leave

- Pre-pack important documents, medication, water and other necessities in a ready to "gobag."
- Keep your vehicle fueled during high fire danger periods.
- Prepare to take durable medical goods, oxygen and any other special needs with you.

EVACUATION TIPS

Grab Your Go-Bag(s)

Have a **Go-Bag** for each member of the household stored near your vehicle with at least:

- A change of clothes and a jacket.
- Medications for a week.
- Spare eyeglasses and sunglasses.
- Electronics cables (cellphone, laptop, etc.)

Animals

Have pet food in a **Pet Go-Bag** with leashes, poopbags, water dish, food, medications, kennel/carrier.

CONTRAFLOW

For a Contraflow system to work safely and efficiently take the following action:

DO obey posted signage, slow down and follow the flow of traffic at a safe distance.

DON'T make right or left turns where "Reverse Lane in Effect" signs are posted. This will interrupt the reverse lane flow, and is the same as turning the wrong way on a oneway street.

Ignoring the contraflow route is incredibly dangerous, (even during a practice exercise,) and may keep those who need to evacuate form being able to do so.



If you need help getting out of your home in an emergency, be proactive and plan ahead. Find multiple, responsible friends or neighbors to help.

Do not rely on First Responders. During an emergency firefighters, police, or EMS may not be able to reach you in time.

Communicate Text. Don't Call.

Send a text message to your out-of-state-contact when evacuating, indicating destination. Follow up when you arrive at your destination.

Neighbors

Know who in your neighborhood might need help to evacuate.

Coordinate responsibilities for children, those who need extra help, and pets. Have a back-up plan.

RED-FLAG-DAY NO PARKING

DO follow posted signage and these communication channels for updates:

- Nixle alerts for real-time updates from Orinda Police Department
- CWSalerts for Contra Costa County alerts and notification
- · National Weather Service (NWS) website

DON'T park within 5 feet from the edge of the City paved roadway while red flag warnings are in effect in the designated neighborhoods where the above signs are present.

 Vehicles are allowed five minutes of active loading and unloading in residential neighborhoods with Red Flag parking restrictions if necessary.

EMERGENCY CONTACT

- Predesignate an out-of-state contact and program the contact's cell number into each family member's cell phone.
- The out-of-state-contact will be the clearinghouse for your family's text messages. This prevents too many texts or calls in and out of the local area, freeing up lines for emergency responders.

Out-Of-State Emergency Contact Person

Name:		
Phone 1:		
Phone 2:		
Email:		

When we evacuate, we will meet at:



For more useful information on evacuations, please review the Lamorinda Residents Guide to Wildfire Preparedness and Evacuation.